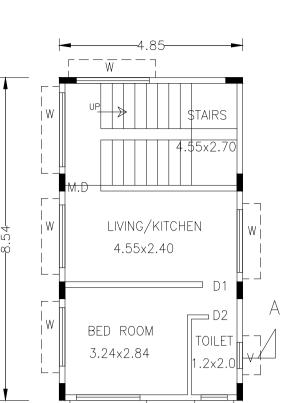
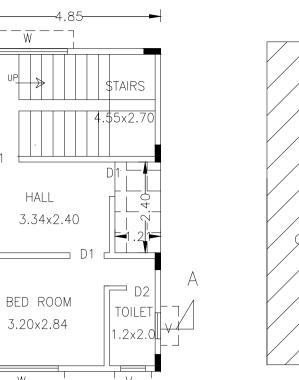


GROUND FLOOR PLAN



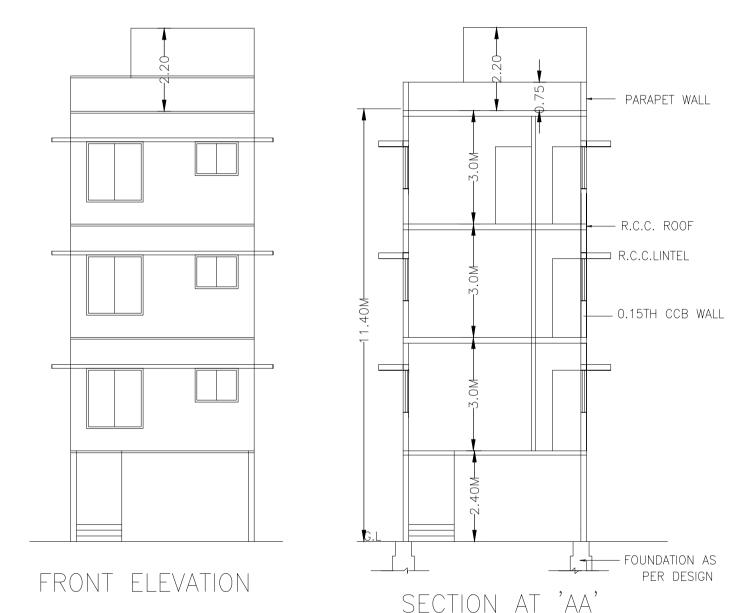
FIRST FLOOR PLAN

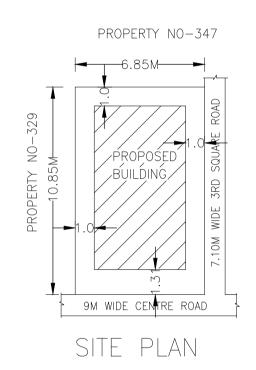


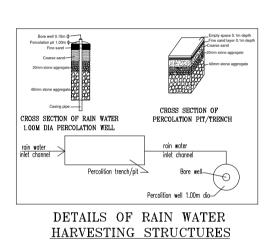
SECOND FLOOR PLAN

TERRACE FLOOR PLAN

STILT FLOOR PLAN







Block : A (RESIDENTIAL)

Floor Name	Total Built Up	Deductions (A	rea in Sq.mt.)	Proposed FAR Area (Sq.mt.)	Total FAR Area	Tnmt (No.)
	Area (Sq.mt.)	StairCase	• • • • • • • • • • • • • • • • • • • •			
Terrace Floor	8.88	8.88	0.00	0.00	0.00	00
Second Floor	38.51	0.00	0.00	38.51	38.51	00
First Floor	41.42	0.00	0.00	41.42	41.42	01
Ground Floor	41.42	0.00	0.00	41.42	41.42	01
Stilt Floor	41.42	0.00	33.77	0.00	7.65	00
Total:	171.65	8.88	33.77	121.35	129.00	02
Total Number of Same Blocks	1					
Total:	171.65	8.88	33.77	121.35	129.00	02

SCHEDULE OF JOINERY:

BLOCK NAME	NAME	LENGTH	HEIGHT	NOS
A (RESIDENTIAL)	D2	0.75	2.10	03
A (RESIDENTIAL)	D1	0.91	2.10	05
A (RESIDENTIAL)	M.D	1.10	2.10	02

SCHEDULE OF JOINERY:

BLOCK NAME	NAME	LENGTH	HEIGHT	NOS	
A (RESIDENTIAL)	V	1.00	0.60	09	
A (RESIDENTIAL)	W	2.20	1.20	20	
UnitBUA Table for Block : A (RESIDENTIAL)					

UnitBUA Table for Block :A (RESIDENTIAL)

FLOOR	Name	UnitBUA Type	UnitBUA Area	Carpet Area	No. of Rooms	No. of Tenement
FIRST FLOOR PLAN	SPLIT R2	FLAT	79.93	79.93	3	1
GROUND FLOOR PLAN	SPLIT R1	FLAT	41.42	41.42	3	1
SECOND FLOOR PLAN	SPLIT R2	FLAT	0.00	0.00	3	0
Total:	-	-	121.35	121.35	9	2

Block USE/SUBUSE Details

Block Name	Block Use	Block SubUse	Block Structure	Block Land Use Category
A (RESIDENTIAL)	Residential	Plotted Resi development	Bldg upto 11.5 mt. Ht.	R

Required Parking(Table 7a)

Block Type		Sublica	Area	Units		Car		
Name	Type	SubUse	(Sq.mt.)	Reqd.	Prop.	Reqd./Unit	Reqd.	Prop.
A (RESIDENTIAL)	Residential	Plotted Resi development	50 - 225	1	-	1	1	-
	Total :		-	-	-	-	1	1

Parking Check (Table 7b)

Vehicle Type	Re	qd.	Achieved		
verlicie Type	No.	Area (Sq.mt.)	No.	Area (Sq.mt.)	
Car	1	13.75	1	13.75	
Total Car	1	13.75	1	13.75	
TwoWheeler	-	13.75	5	12.50	
Other Parking	-	-	-	7.52	
Total		27.50		33.77	

FAR &Tenement Details

Block	No. of Same Bldg	Total Built Up Area (Sq.mt.)	Deductions (Area in Sq.mt.)		Proposed FAR Area (Sq.mt.)	Total FAR Area (Sq.mt.)	Tnmt (No.)	
			StairCase	Parking	Resi.			
A (RESIDENTIAL)	1	171.65	8.88	33.77	121.35	129.00	02	
Grand Total:	1	171.65	8.88	33.77	121.35	129.00	2.00	

Approval Condition:

This Plan Sanction is issued subject to the following conditions:

1. Sanction is accorded for the Residential Building at 348, AUSTIN TOWN QUARTERS, Bangalore. a).Consist of 1Stilt + 1Ground + 2 only.

2. Sanction is accorded for Residential use only. The use of the building shall not be deviated to any

3.33.77 area reserved for car parking shall not be converted for any other purpose.

4. Development charges towards increasing the capacity of water supply, sanitary and power main has to be paid to BWSSB and BESCOM if any. 5. Necessary ducts for running telephone cables, cubicles at ground level for postal services & space

for dumping garbage within the premises shall be provided. 6. The applicant shall INSURE all workmen involved in the construction work against any accident / untoward incidents arising during the time of construction.

7. The applicant shall not stock any building materials / debris on footpath or on roads or on drains. The debris shall be removed and transported to near by dumping yard.

8. The applicant shall maintain during construction such barricading as considered necessary to prevent dust, debris & other materials endangering the safety of people / structures etc. in & around the site.

9. The applicant shall plant at least two trees in the premises.

having a minimum total capacity mentioned in the Bye-law 32(a).

10.Permission shall be obtained from forest department for cutting trees before the commencement

11.License and approved plans shall be posted in a conspicuous place of the licensed premises. The building license and the copies of sanctioned plans with specifications shall be mounted on a frame and displayed and they shall be made available during inspections. 12.If any owner / builder contravenes the provisions of Building Bye-laws and rules in force, the

Architect / Engineer / Supervisor will be informed by the Authority in the first instance, warned in the second instance and cancel the registration if the same is repeated for the third time. 13.Technical personnel, applicant or owner as the case may be shall strictly adhere to the duties and responsibilities specified in Schedule - IV (Bye-law No. 3.6) under sub section IV-8 (e) to (k).

14. The building shall be constructed under the supervision of a registered structural engineer. 15.On completion of foundation or footings before erection of walls on the foundation and in the case of columnar structure before erecting the columns "COMMENCEMENT CERTIFICATE" shall be obtained. 16.Drinking water supplied by BWSSB should not be used for the construction activity of the building. 17. The applicant shall ensure that the Rain Water Harvesting Structures are provided & maintained in good repair for storage of water for non potable purposes or recharge of ground water at all times

18.If any owner / builder contravenes the provisions of Building Bye-laws and rules in force, the authority will inform the same to the concerned registered Architect / Engineers / Supervisor in the first instance, warn in the second instance and cancel the registration of the professional if the same is repeated for the third time.

19. The Builder / Contractor / Professional responsible for supervision of work shall not shall not materially and structurally deviate the construction from the sanctioned plan, without previous approval of the authority. They shall explain to the owner s about the risk involved in contravention of the provisions of the Act, Rules, Bye-laws, Zoning Regulations, Standing Orders and Policy Orders of

20.In case of any false information, misrepresentation of facts, or pending court cases, the plan sanction is deemed cancelled.

Special Condition as per Labour Department of Government of Karnataka vide ADDENDUM (HosadaagiHoodike) Letter No. LD/95/LET/2013, dated: 01-04-2013:

1.Registration of

Applicant / Builder / Owner / Contractor and the construction workers working in the construction site with the "Karnataka Building and Other Construction workers Welfare Board"should be strictly adhered to

2. The Applicant / Builder / Owner / Contractor should submit the Registration of establishment and list of construction workers engaged at the time of issue of Commencement Certificate. A copy of the same shall also be submitted to the concerned local Engineer in order to inspect the establishment and ensure the registration of establishment and workers working at construction site or work place. 3. The Applicant / Builder / Owner / Contractor shall also inform the changes if any of the list of workers engaged by him.

4.At any point of time No Applicant / Builder / Owner / Contractor shall engage a construction worker in his site or work place who is not registered with the "Karnataka Building and Other Construction workers Welfare Board".

1.Accommodation shall be provided for setting up of schools for imparting education to the children o f construction workers in the labour camps / construction sites.

2.List of children of workers shall be furnished by the builder / contractor to the Labour Department

3. Employment of child labour in the construction activities strictly prohibited.

4. Obtaining NOC from the Labour Department before commencing the construction work is a must. 5.BBMP will not be responsible for any dispute that may arise in respect of property in question. 6.In case if the documents submitted in respect of property in question is found to be false or fabricated, the plan sanctioned stands cancelled automatically and legal action will be initiated.

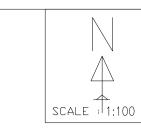
The plans are approved in accordance with the acceptance for approval by the Assistant Director of town planning (EAST) on date: 24/07/2019 vide lp number: BBMP/Ad.Com./FST/0342/19-20 to terms and conditions laid down along with this building plan approval.

Validity of this approval is two years from the date of issue.

ASSISTANT DIRECTOR OF TOWN PLANNING (EAST

BHRUHAT BENGALURU MAHANAGARA PALIKE

COLOR INDEX PLOT BOUNDARY ABUTTING ROAD PROPOSED WORK (COVERAGE AREA)



AREA STATEMENT (BBMP)	VERSION NO.: 1.0.9	
AREA STATEMENT (BBMP)	VERSION DATE: 01/11/2018	
PROJECT DETAIL:	·	
Authority: BBMP	Plot Use: Residential	
Inward_No: BBMP/Ad.Com./EST/0342/19-20	Plot SubUse: Plotted Resi development	
Application Type: Suvarna Parvangi	Land Use Zone: Residential (Main)	
Proposal Type: Building Permission	Plot/Sub Plot No.: 348	
Nature of Sanction: New	PID No. (As per Khata Extract): 71-54-348	
Location: Ring-II	Locality / Street of the property: AUSTIN TO	OWN QUARTERS
Building Line Specified as per Z.R: NA		
Zone: East		
Ward: Ward-114		
Planning District: 207-Unclassified		
AREA DETAILS:	•	SQ.MT.
AREA OF PLOT (Minimum)	(A)	74.32
NET AREA OF PLOT	(A-Deductions)	74.32
COVERAGE CHECK		
Permissible Coverage area (75	.00 %)	55.74
Proposed Coverage Area (55.7	,	41.42
Achieved Net coverage area (,	41.42
Balance coverage area left (19	0.27 %)	14.32
FAR CHECK		
Permissible F.A.R. as per zonir		130.06
Additional F.A.R within Ring I a		0.00
Allowable TDR Area (60% of P		0.00
Allowable max. F.A.R Plot with	in 150 Mt radius of Metro station (-)	0.00
Total Perm. FAR area (1.75)		130.06
Residential FAR (94.07%)		121.35
Proposed FAR Area		129.00
Achieved Net FAR Area (1.74)	129.00
Balance FAR Area (0.01)		1.06
BUILT UP AREA CHECK		
Proposed BuiltUp Area		171.65
Achieved BuiltUp Area		171.65

Approval Date: 07/24/2019 5:20:12 PM Payment Details

EXISTING (To be retained)

EXISTING (To be demolished)

Number Number Number	Challan	Receipt	Amount (INIR)	mount (INP) Payment Mode		Payment Date	Remark
	Number Payment bal		i ayineni bate	Remark			
1	BBMP/8463/CH/19-20	BBMP/8463/CH/19-20	996	Online	8692481847	07/04/2019	
'	BBMP/8463/CH/19-20 E	BBIVIF/0403/CH/19-20 990		Online	0092401041	12:56:36 PM	_
	No.	Head			Amount (INR)	Remark	
	1	Scrutiny Fee			996	-	

OWNER / GPA HOLDER'S SIGNATURE

OWNER'S ADDRESS WITH ID NUMBER & CONTACT NUMBER :

Mr.SYED HANIEF AND Mrs.RIZWANA TABASSUM NO-348, AUSTIN TOWN QUARTERS BANGALORE.

ARCHITECT/ENGINEER /SUPERVISOR 'S SIGNATURE MEHBOOB BASHA 03,6TH CROSS, 5TH MAIN, VENKATARANGAPURAM, BANGALORE E-3150/2007-08

PROJECT TITLE

PLAN OF PROPOSED RESIDENCIAL BUILDING ATSITE NO-348, SITUATQUARTERS, NEW WARD NO-114 (OLD WARD ED AT AUSTIN TOWNNO-71), BANGALORE. PID NO: 71-54-348

DRAWING TITLE : 362630632-04-07-2019 11-25-59\$_\$6-8M10-5M-SGFS-1U-MUNTAJ

SHEET NO : 1